WATER DATA **& PROGRAMS**



The VLAWMO watershed is home to 17 lakes, Lambert Creek, and over 500 wetlands. Currently, VLAWMO has 7 lakes impaired for nutrients, and Lambert Creek is impaired for bacteria during storm events. Total Phosphorus (TP) from excess nutrients is one of the most common pollutants threatening our local waterbodies.

See the full water monitoring

report for more information on

the health of the watershed,

including impairment details.

Watershed improvement projects are

fueled by planning and studies. Check out our full 2024 Annual Report for more on the year's major projects, including: City of White Bear Lake Street

Elmwood Park Curb Cut Raingarden

Wilkinson Lake Deep-Water Wetland Deep Lake Shoreline Restoration

Groundwater conservation projects

administers the MN Wetland Conservation

Act (WCA). WCA oversees new development

GRANT PROGRAMS

VLAWMO awarded 23 grants in 2024. These

2 no-mow/low-mow turf replacements

6 smart irrigation controllers to reduce

native plant restorations/pollinator

PROJECTS

Rehabilitation

REGULATIONS

wetland conservation.

grants helped fund:

gardens

7

5 rain barrels

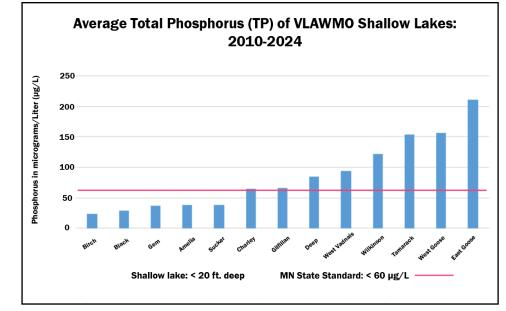
1 vegetated swale

groundwater use

6 curb cut raingardens

As a local governing unit, VLAWMO

and banking credits as they pertain to



FINANCE

VLAWMO's primary income source is Storm Sewer Utility (SSU) fees. In 2024, the average single family homeowner in the watershed paid \$64.89 over the course of the year (\$5.41 per month) to support watershed projects and programs. Additional project funding came from grants from the Minnesota Board of Water and Soil Resources (BWSR), and the Minnesota Pollution Control Agency (MPCA).



Planting for clean water brightens up yards and provides critical habitat for pollinators and wildlife. ong-rooted native plants boost water quality by reducing runoff and helping water soak into the ground. VLAWMO grants fund a variety of these projects each year.

60 What can you do?

ADOPT-A-DRAIN

Keeping a local stormdrain free from debris is a convenient way to protect water, as our stormdrains send water directly to local lakes, rivers, and wetlands, Remember the phrase, "only rain down the drain!" Visit adopt-a-drain.org to find your drain, give it a name, and get started as a local water leader.

CONSERVE WATER

One of the easiest ways to conserve water is to stick to a lawn mowing height of 3" or more. This simple step reduces the need for irrigation, especially in dry times. Find water-friendly lawn care advice, smart deicing strategies, and more tips at vlawmo.org/

VOLUNTEER

Volunteers play a major role in keeping our watershed healthy. The Watershed Action Volunteers (WAV) group is made up of local residents learning more about the watershed while building community and making a difference. Interested in joining this wave of action? Short-term, long-term, and citizen advisory roles are available.


www.vlawmo.org/get-involved



Adopt-a-Drain volunteers help out close to home and on their own time. Clean drains lead to cleaner water!

0

@VLAWMO



VLAWMO is a unit of local government co-created by Gem Lake, Lino Lakes, North Oaks, Vadnais Heights, White Bear Lake, and White Bear Township. Together we use science and partnerships to protect and improve the water resources in the watershed.



Greetings,

I am pleased to share an annual update from VLAWMO. This year as in the past, collaboration with our partners remained a critical component of our work to protect and improve the water resources in our watershed.

2024 saw progress on numerous capital projects with our partners, several of which are highlighted on the following pages. Installation of multiple curb cut raingardens coincided with street reconstruction projects in the City of White Bear Lake and the City of Vadnais Heights. Partnership with the North Oaks Home Owners' Assocation was vital to continued restoration efforts on wetland habitats around Deep Lake's shoreline. Wetland enhancement at the Wilkinson Lake deep-water wetland also continued in the past year. We invite you to learn more in the snapshots found on the following pages, or visit vlawmo.org to review our full 2024 Annual Report.

It is an honor to work with VLAWMO's outstanding partners, leadership, staff, and watershed residents. We look forward to more community collaboration in 2025!

2024 Board	Jim Lindner	Andrea West	Kath
of Directors:	Gem Lake	White Bear Lake	Vadr

Photo: Clean Water MN

2024 Watershed AT A GLANCE



Phil Belfiori Administrator 651-204-6073 Phil.Belfiori@vlawmo.org

herine Doll Kanne

nais Heights

Ed Prudhon

White Bear Township

John Schuman, **Grover Savre** North Oaks

Rob Rafferty

Lino Lakes

Map Key:

Water monitoring sites

Highlighted projects

WILKINSON LAKE **DEEP-WATER WETLAND RESTORATION**

In 2024, VLAWMO and North Oaks Company (NOC) continued restoration efforts on this deep-water wetland, which removes nutrients from water before it flows into Wilkinson Lake. 2024 brought buckthorn removal, native seed establishment, and wetland enhancement plantings to stabilize and protect shorelines, prevent erosion, and benefit pollinators. The project is funded by the U.S. Environmental Protection Agency (EPA) 319 grant funds administered by the Minnesota Pollution Control Agency (MPCA), with a local cash match shared equally between VLAWMO and NOC.



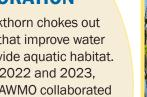
COMMUNITY INPUT ON WATERSHED MANAGEMENT PLAN

VLAWMO is developing its fifth **Comprehensive Watershed Management** Plan, a guide to watershed projects and programs from 2027-2036. In 2024, VLAWMO sought input from people who live in, work in, and visit the watershed. Online and hard copy surveys gathered feedback on various water topics. Staff held virtual coffee chats, in-person workshops, and presentations to allow for public input and learning about the watershed. These findings will inform further Plan development.



DEEP LAKE SHORELINE RESTORATION

Invasive buckthorn chokes out native plants that improve water quality and provide aquatic habitat. Throughout 2022 and 2023, NOHOA and VLAWMO collaborated to fund restoration work completed by contractors. 2024 brought the addition of work in NOC-owned areas. VLAWMO's partnership funding focused on wetland shoreline areas.





Charley

GROUNDWATER **CONSERVATION**

In 2024, VLAWMO partnered with 4 HOAs and 2 communities to install smart irrigation controllers covering over 170 acres. These devices provide real-time information on water usage, saving users water and money. VLAWMO also partnered with the City of Vadnais Heights to pair their water efficiency rebate program with VLAWMO grant opportunities.

Gilfillan

Lambert mbert Creek

Ox

Grass

Tamarack Fish

Amelia

 \bigcirc

O Wilkinson

Black

 \bigcirc









Gloria Tessier

Susan Mille

Gem Lake

North Oaks

Andy Nelson, Tom Hoffman Lino Lakes

White Bear Lake

White Bear Township

Terry Huntrods

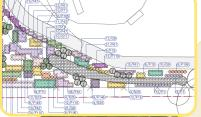
Jami Philip



Sucker

Pleasant







ELMWOOD PARK CURB CUT RAINGARDEN

VLAWMO partnered with the City of Vadnais Heights to install a 1200-square foot curb cut raingarden at Elmwood Park. Raingarden installation coincided with a City street reconstruction project adding a new path and parking spaces at the park. The raingarden will educe the area's stormwater volume. After spring 2025 planting, the raingarden will contain over 1000 plants to create pollinator habitat.

WHITE BEAR LAKE STREET REHABILITATION

East

Goose

VLAWMO partnered with the City of White Bear Lake and Ramsey County Soil and Water Conservation Division to construct five curb cut raingardens



alongside the City's street rehabilitation project. These raingardens will treat stormwater runoff before it reaches Lambert Creek. Native plants will filter pollutants and provide pollinator habitat.

