

OUR WATERSHED

VLAWMO was formed in 1983 to protect the Vadnais
Lake watershed area in northern Ramsey County and a
small portion of Anoka County. Our organization was
formed through a Joint Powers Agreement (JPA) with the
6 municipalities that encompass part or all of the
watershed.

VLAWMO covers approximately 25 square miles and incudes portions of Vadnais Heights, White Bear Township, White Bear Lake, Gem Lake, Lino Lakes and all of North Oaks. Every drop of water that falls within our watershed ends up in Vadnais Lake. Vadnais Lake is the drinking water reservoir for approximately 400,000 customers in the St. Paul area.

VLAWMO manages: 17 Lakes -- 4.5 miles of creek -- 500+ wetlands

Why Water Matters



INFO AT: WWW.VLAWMO.ORG

WORKSHOPS & TRAININGS

Shallow Lakes Forum Soggy Yard Solutions Raingardens/BMP Workshops **Teacher Trainings**

COMMUNITY **EVENTS**

Marketfest **Taste of Vadnais North Oaks Community Fair Water Resource Expo** Minne-taste

DRAGONFLY CITIZEN SCIENCE

139 volunteers in 2014 **Programs for:** Kids/students ages 3-16 **Families**

Adults & Senior Citizens

VOLUNTEERS

Citizen Lake Monitoring Program (CLMP) **Watershed Action Volunteers** (WAV)

REGULATORY

MS4 training - in Partnership with MECA and MPCA **Turf Management training**

TMDL Implementation Plan Workshops

EDUCATION

PUBLICATIONS

News columns in local paper E-newsletter **Brochures and Handouts** Interpretive project signs

Redesigned in 2014

More visual and user friendly

WEBSITE

ANNUAL REPORT

Redesigned in 2014 **New Infographic Summary for 2014**

SOCIAL MEDIA

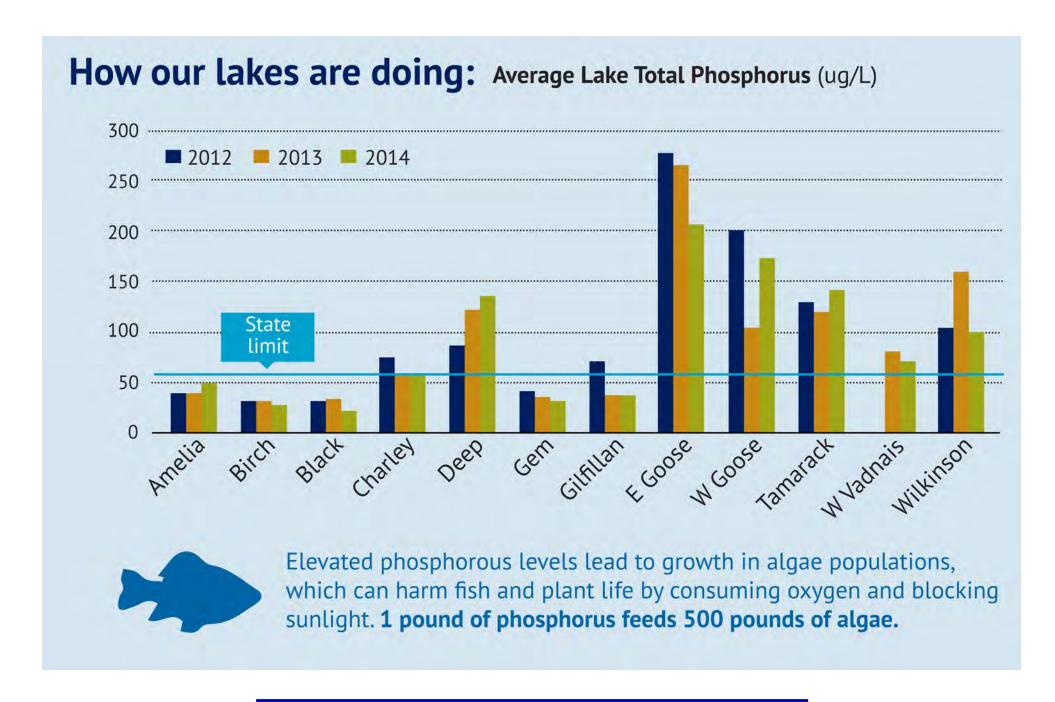
Facebook

Twitter

EDUCATION & COMMUNICATION PROGRAMS

ADDRESS THESE PRIORITY CONCERNS

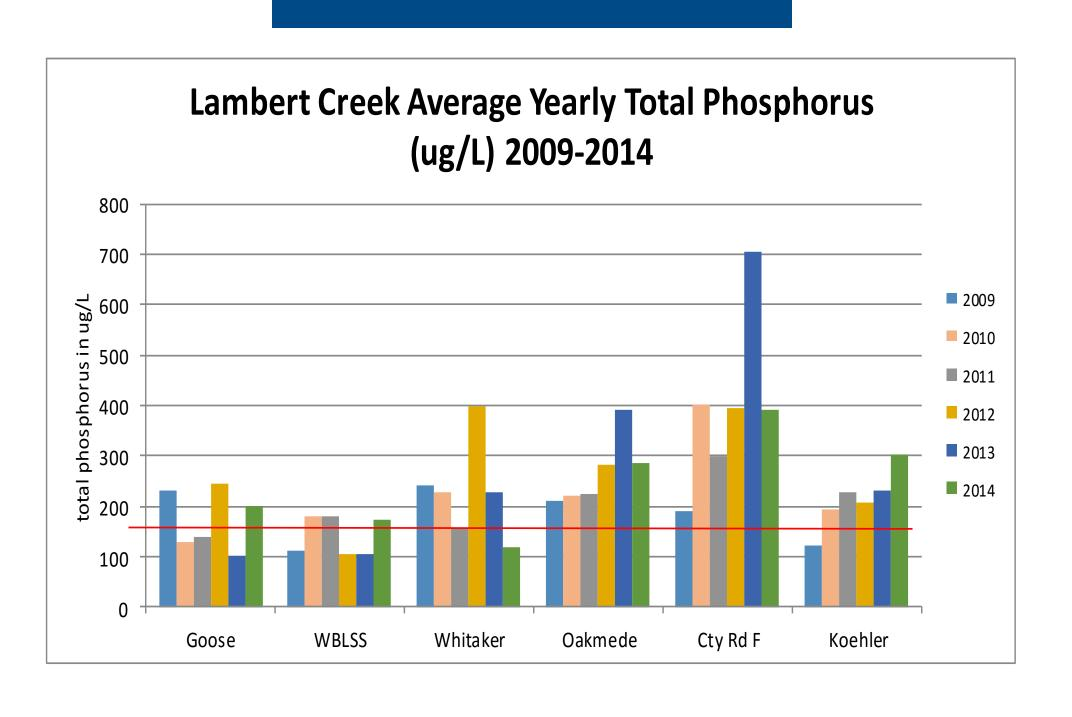
- Threatened or impaired natural and surface water resources
- Threatened or impaired groundwater
- Need for education and involvement from citizens and stakeholders
- Invasive and exotic species



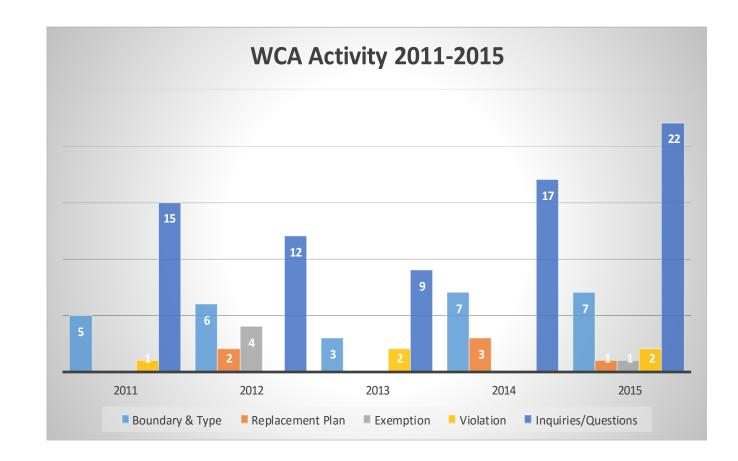
Lakes

During the period of VLAWMO's current water plan, the trend of data shows that much of the water within the area has not worsened, or has improved from previous decades, largely satisfying the policy of maintaining water quality.

Creek



Wetland Conservation Act



Field Work



Sediment core sampling on East Goose Lake July, 2015

Monitoring

Monitoring our lakes, streams, and wetlands gives us vital information to track water quality trends, and to identify the best places to build projects to protect and improve our water and natural resources. This means we spend money more efficiently and reach our water quality goals faster.

VLAWMO samples 12 lakes and 6 locations on Lambert Creek. We also measure water flow rates, precipitation, and lake water levels. Part of monitoring includes tracking of aquatic plants and animals, including invasive species like the Zebra Mussel. Cutting edge technology is used for projects such as lake sediment coring and biological bacterial source tracking to make sure we have the most accurate data for research and projects.





LANDSCAPE 1

Year started: 2007 Total grants awarded: 62

Total funds awarded: \$53,500

LANDSCAPE 2

Year started: 2009

Total grants awarded: 5

Total funds awarded: \$21,000

RAINBARREL

Year started: 2011

Total grants awarded: 59

Total funds awarded: \$3,980

COMMUNITY BLUE

Year started: 2015


Total grants awarded: 2

Total funds awarded: \$9,950

GRANT PROGRAMS



The maximum reimbursement is design costs. \$2,000 for this program. Typical projects include raingardens, shoreline restoration, native habitat restoration, or pervious paver installation.



The Landscape Level 1 Program | The Landscape Level 2 Program | The reimburses property owners is for projects with a larger total reimburses residents 50% of the to those who accomplish 75% of the costs associated with cost (minimum total cost of cost towards the purchase of grant goals through education, implementing approved water \$10,000) and will reimburse up up to 2 rainbarrels. Applicants collaboration, innovation, and quality improvement projects. to 75% of the installation and are limited to \$125 maximum meaningful interactions between



reimbursement per rainbarrel.



Rainbarrel Program Grants up to \$10,000 are awarded citizens and our local water resources. Examples include Heritage Estates Outdoor Learning Center, and Tamarack Nature Center's "Under the Boardwalk" macroinvertebrate and education program.

GRANT PROGRAMS

ADDRESS THESE PRIORITY CONCERNS

- Threatened or impaired natural and surface water resources
- Need for education and involvement from citizens and stakeholders






IT TAKES A VILLAGE: THE PEOPLE BEHIND VLAWMO

- Board of Directors—one elected official from each of the six communities in VLAWMO
- Technical Commission—representative from each community appointed by the Board
- . **Staff**—Four full-time plus a summer intern
- **Consultants** are required for a variety of purposes including auditing, bookkeeping, engineering, and technical assistance





PARTNERSHIP IN ACTION:

The restoration of the shoreline on the north side of Birch Lake is an example of how collaborating with our partners makes for a fantastic project.

A weed infested area with erosion issues is now filled with native plants thanks to the Birch Lake Improvement District, Ramsey Conservation District, the City of White Bear Lake, the DNR and VLAWMO.

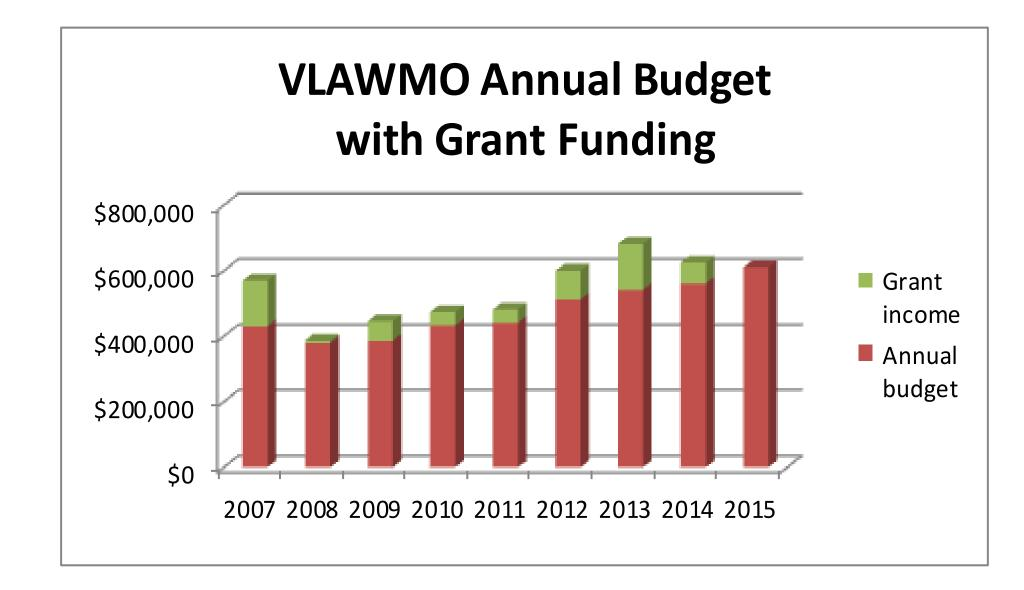
PARTNERSHIPS

One of VLAWMO's greatest successes is working together with partners to use resources wisely and maximize our effectiveness and existing capacity. VLAWMO has been fortunate to receive grants over the years to implement some of our projects which allows us to do more to protect our water resources.

Partners include Cities, Counties, the State of
Minnesota, homeowners associations, lake
associations, educational groups such as SEEK and
Northland NEMO, water resource groups such as Blue
Thumb and Metro Watershed Partners and many
others. Working together we are able to get more
done to protect our water resources!



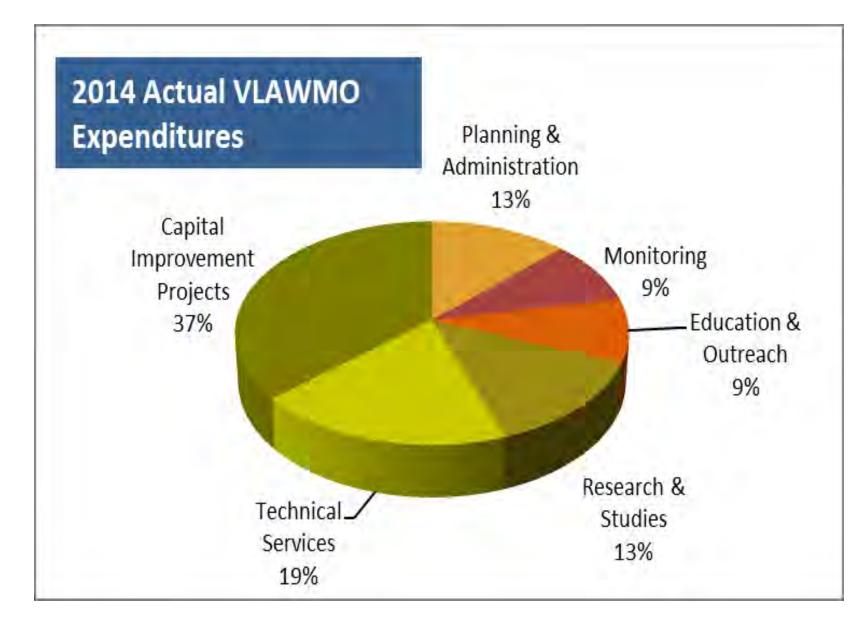




INCOME: The VLAWMO is funded through a Storm sewer utility (SSU) fee. The SSU fee support is based on an average amount of stormwater flowing off of impervious surface of a property rather than its tax value. Grants provide an important but unpredictable source of income.

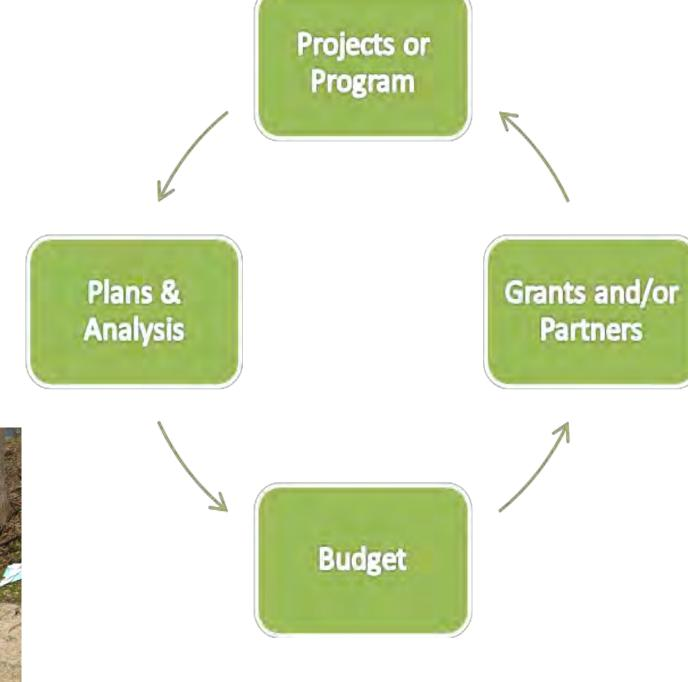
EXPENSES: about 70% of the VLAWMO budget spent on direct project related expenses. Materials, labor, technical assistance, site assessment and analysis, grant management and an education component have gone into multiple projects around the watershed.

The other 30% of expenditure support the programs critical to the mission of the watershed including the monitoring program, education and outreach, and planning and administration.





Lambert Creek Bend 2009





Fall 2001




Creek Bend project Spring 2011

VLAWMO OPERATIONS

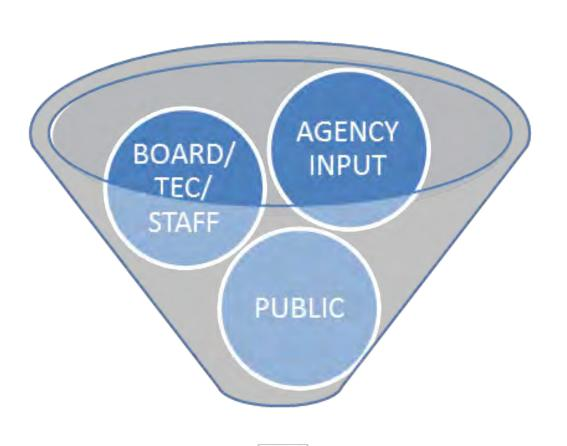
Plans & analysis identify possible projects to help our ailing impaired waters (TMDL Report) or keep healthier waters clean (Birch Lake and other Sustainable Lake Management Plans (SLMP) and Subwatershed studies prioritizing cost effective projects.

Budgeted funds, grants and critical partnership are the foundation of getting effective Programs or targeted Projects like the Lambert Creek Bend project installed





Stakeholder Engagement
Agency Assessment request



The 2006-2016 Water Management Plan expires December 31, 2016

May

2015

2016

August

DRAFT 10-YEAR UPDATE

Additional comment on sections??

Draft 10-YEAR UPDATE is completed

Comments from Review Agencies, authorities, Board & TEC

Review Agencies have 60 days to comment

Revise plan and respond to comments

VLAWMO Board approval & sent to BWSR

Water Plan sent to BWSR who has 90 days to consider & act

BWSR Board approval

Updates go to:

Www.vlawmo.org

- Sign up for email updates
- Take the survey on the web
- Call us contact below or
- just check out ourWater Planwebpage

December—

January

February

April—May

June

September

October

VLAWMO Board Approval


Of

10-Year Plan Amendment

Plan Timeline

Stephanie McNamara 651-204-6073

Kristine Jenson 651-204-6074



Vanessa Strong 651-204-6070

Brian Corcoran 651-204-6075