# Packet for Comprehensive Watershed Management Plan Workshop - 6:00pm on April 24, 2024.

Required to be presided over by the VLAWMO Board of Directors.

#### To: VLAWMO Board of Directors

From: Phil Belfiori, Dawn Tanner, Lauren Sampedro, and Nick Voss, with support from

Rachel Olm from Houston Engineering, Inc. (HEI)

Date: April 17, 2024

#### Re: Comprehensive Watershed Management Plan (WMP): April 24 Workshop

The VLAWMO Board is hosting its required Initial meeting on April 24, 6:00-7:00 pm. VLAWMO and HEI staff are facilitating the special workshop session.

The Initial meeting provides an opportunity to bring together input and results of public engagement toward development of VLAWMO's new Comprehensive Watershed Management Plan (WMP) 2027-2036. Engagement so far has been conducted through:

- 1. The required 60-day comment period with State and local review entities
- 2. A watershed-wide and promoted public survey
- 3. A TEC/CAC/Partner survey
- 4. A Board survey that was created using a synthesis of results received from numbers 1-3 (above) and results of that survey

VLAWMO appreciates all of the input and involvement that has been part of the engagement process so far.

During the workshop, we will provide a brief summary of results received and focus in-person time on an activity to look closely at priority issue identification and have an opportunity to hear from attendees.

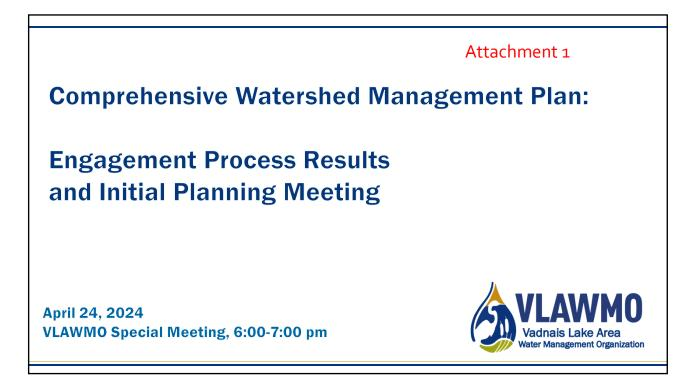
In preparation for the workshop, please review the following attachments and links.

#### Attachments and Links:

- 1. PowerPoint (attached)
- 2. 60-day letters received from review entities https://www.vlawmo.org/index.php/download\_file/4850/
- 3. Public survey results

https://www.vlawmo.org/index.php/download\_file/4851/

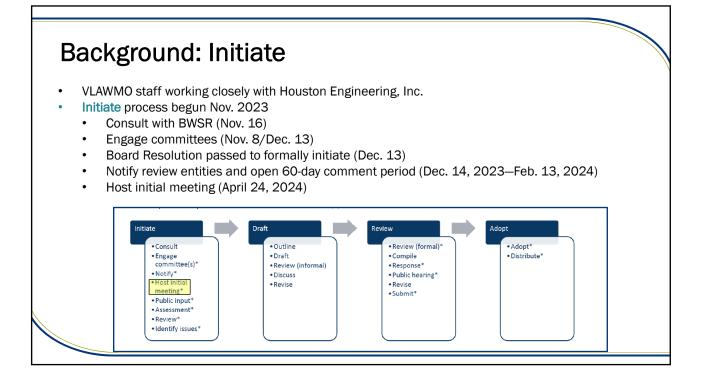
- a. Appendix 1: Public survey coding for Question #4 https://www.vlawmo.org/index.php/download\_file/4852/
- b. Appendix 2: Public survey coding for Question #4 (why) and Question #6 (link) https://www.vlawmo.org/index.php/download\_file/4853/
- 4. TEC/CAC/Partner survey results https://www.vlawmo.org/index.php/download\_file/4854/
- 5. Board survey results <u>https://www.vlawmo.org/index.php/download\_file/4855/</u>



### Agenda for tonight's meeting

- Welcome and thank you for attending
- Thank you for your feedback
- Review engagement process to date
  - Initiate steps completed
  - 60-day comment period responses received
  - Public feedback: 3 surveys
    - General public survey
    - TEC/CAC/Partner survey
    - VLAWMO Board survey
- Priority issue identification exercise



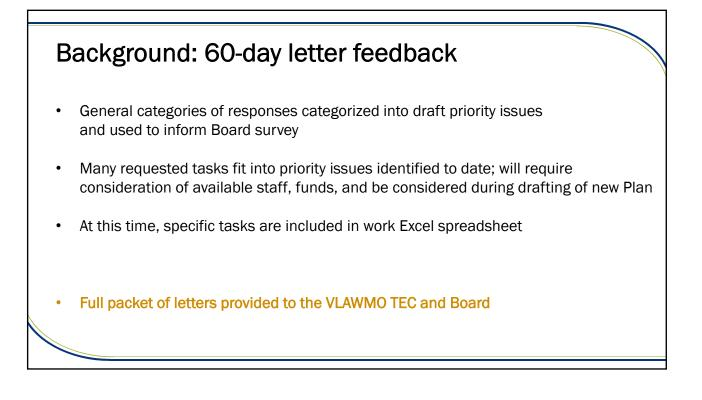


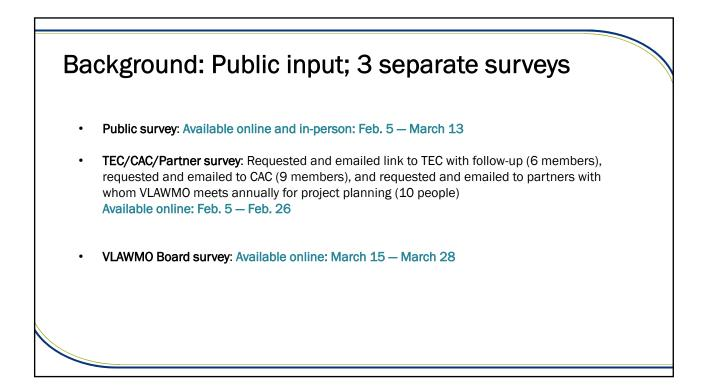
Background: 60-day comment period
-----------------------------------

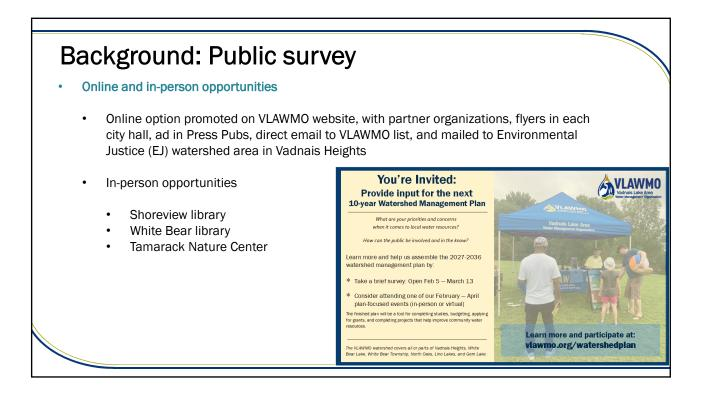
Dec. 14, 2023Anoka SWCDMetro WDReminder email sent on Feb. 6, 2024MN Department of Natural ResourcesCities of Gem Lake, Lino Lakes, North Oaks, Vadnais Heights, White Bear Lake, White Bear TownshipRice Creek WDComments received by Feb. 13, 2024MN Department of AgricultureNorth Oaks Home Owners' AssociationRemsey County, Ramsey County, SWCDMN Department of Health AgencySt. Paul Regional Water ServicesImage: Count of the co	• Emoil	cont on	Plan Review Agencies	Local Plan Review Authorities	Neighboring WDs
Netural ResourcesNorth Oaks, Vadnais Heights, White Bear Lake, White Bear TownshipComments received by Feb. 13, 2024MN Department of AgricultureNorth Oaks Home Owners' AssociationMN Pollution Control AgencyRamsey County, Ramsey County SWCDImage: Control Stream AgencyMN Department of Health AgencySt. Paul Regional Water ServicesMN Board of Water and Soil ResourcesImage: Control Stream Agency			Metropolitan Council		Ramsey-Washington Metro WD
Comments received by Feb. 13, 2024     Agriculture     Agriculture     Agriculture     Agriculture     Association     Association     MN Pollution Control     Agency     MN Department of Health     St. Paul Regional Water Services     MN Board of Water     and Soil Resources	sent c		•	North Oaks, Vadnais Heights, White Bear Lake, White Bear	Rice Creek WD
MN Pollution Control AgencyRamsey County, Ramsey County SWCDMN Department of HealthSt. Paul Regional Water ServicesMN Board of Water and Soil ResourcesImage: County SWCD			•		
MN Board of Water and Soil Resources	byrei	5. 13, 2024		5 5.	
and Soil Resources			MN Department of Health	St. Paul Regional Water Services	
MN Department of					
Transportation			MN Department of Transportation		

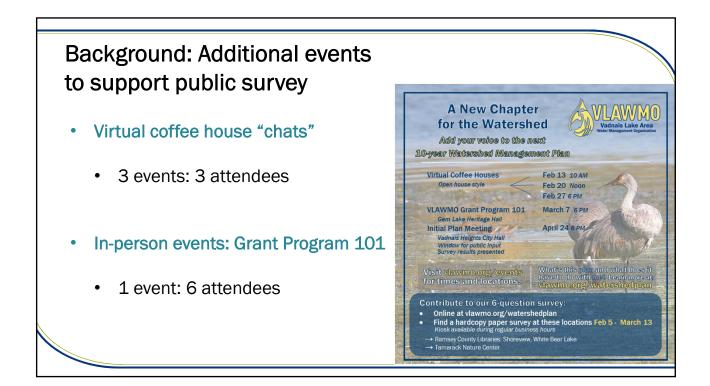
٦

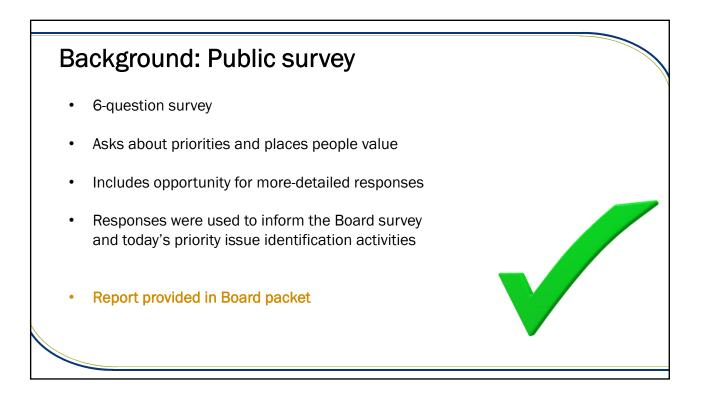
Backg	round: 60-day letters re	eceived	
	Plan Review Agencies	Local Plan Review Authorities	
	Metropolitan Council	City of White Bear Lake	
	MN Department of Natural Resources		
	MN Department of Agriculture		
	MN Pollution Control Agency		
	MN Department of Health		
	MN Board of Water and Soil Resources		
	MN Department of Transportation		
	Thank y	′ou!	

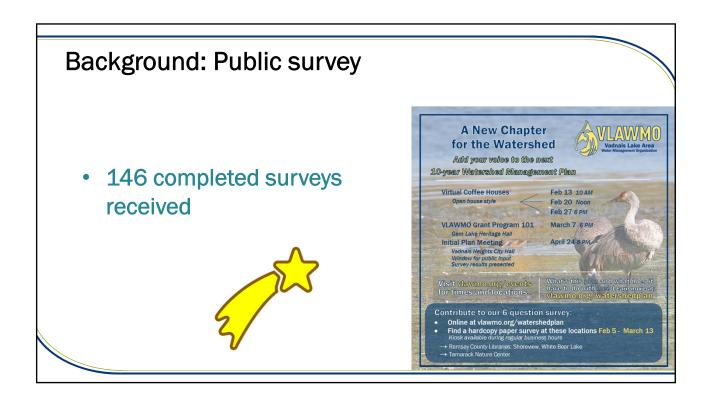


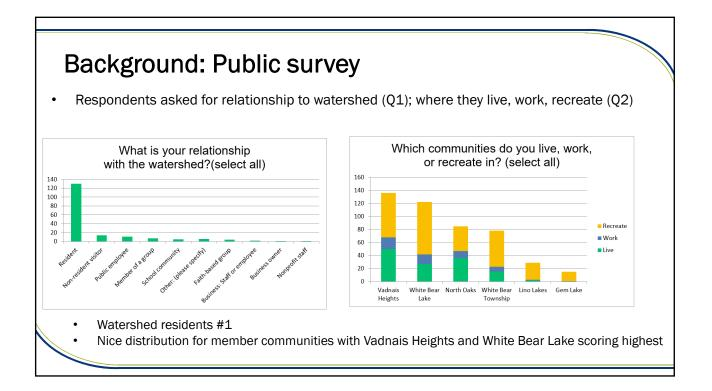


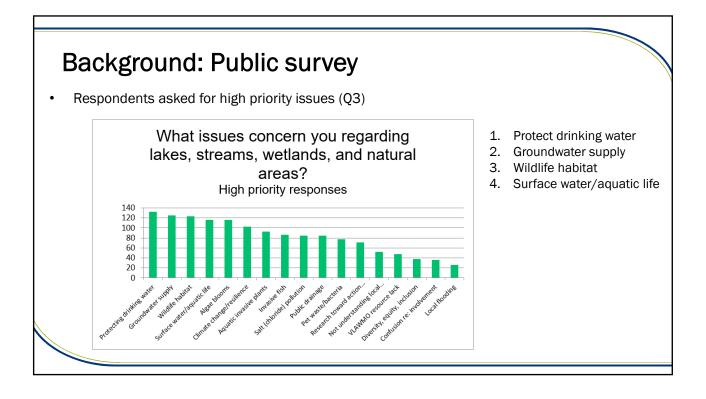




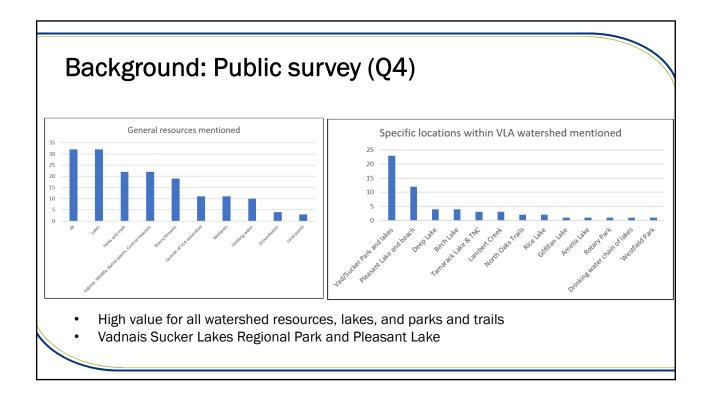


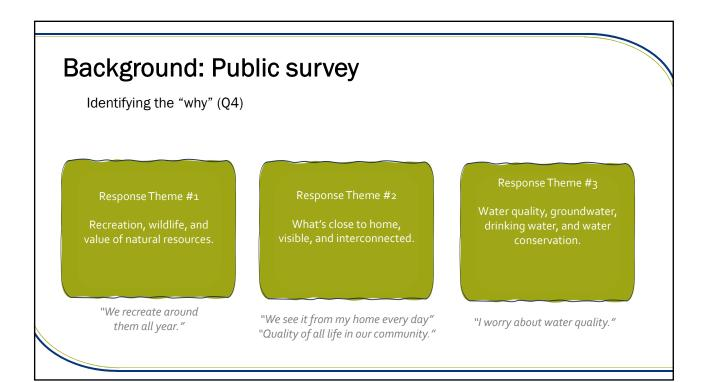


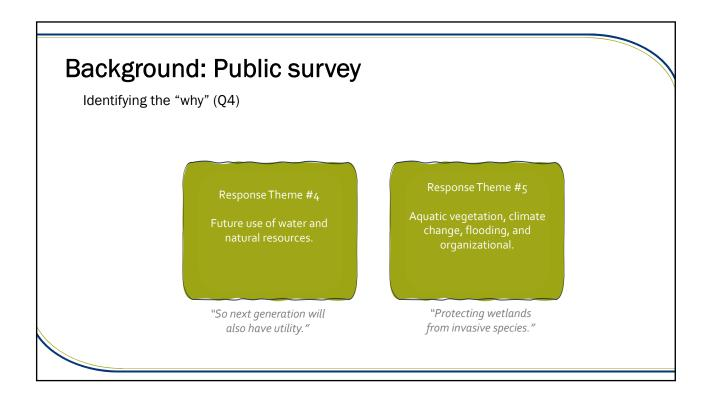


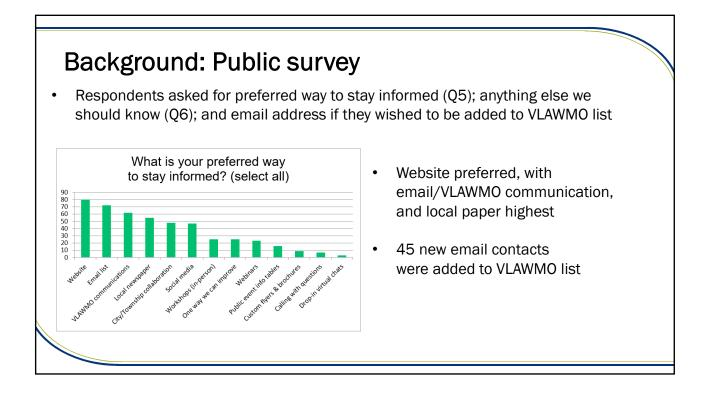


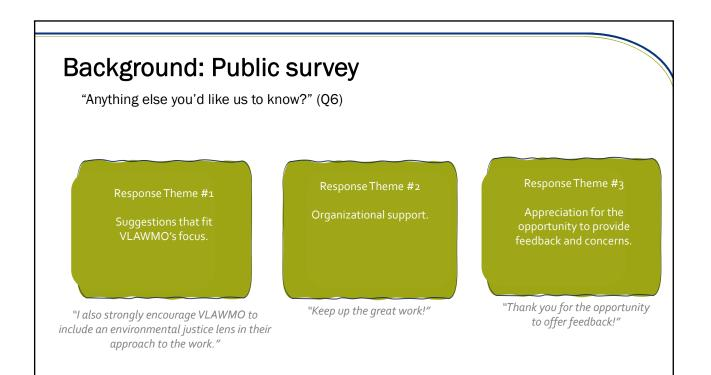
Background: Public survey
Respondents asked for open-ended response (Q4)
Q4: What resources (lakes, rivers, streams, parks, trails) are you most passionate about, and why?
What resources (lakes, rivers, streams, parks, trails) are you most passionate about, and why?Answered127Skipped19
<ul> <li>Responses were coded by VLAWMO staff to show general resources responses and specific watershed locations that were mentioned; a response could be coded for multiple categories depending upon what was mentioned in the comment</li> </ul>





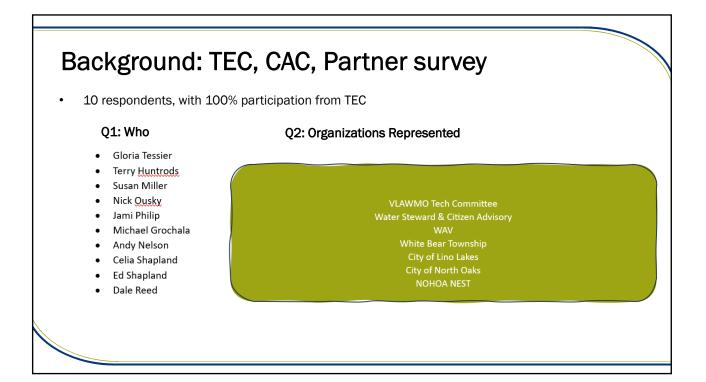


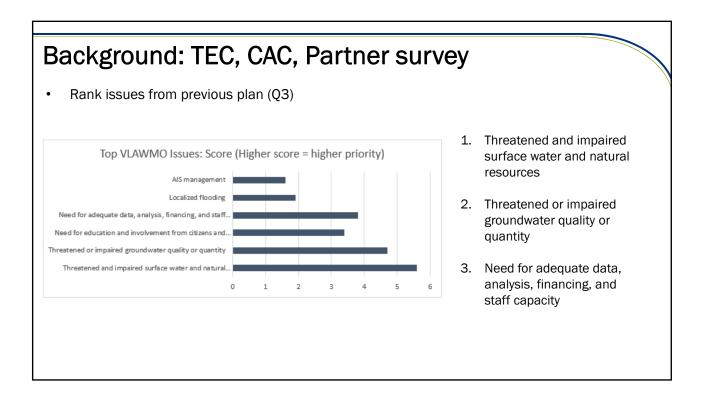


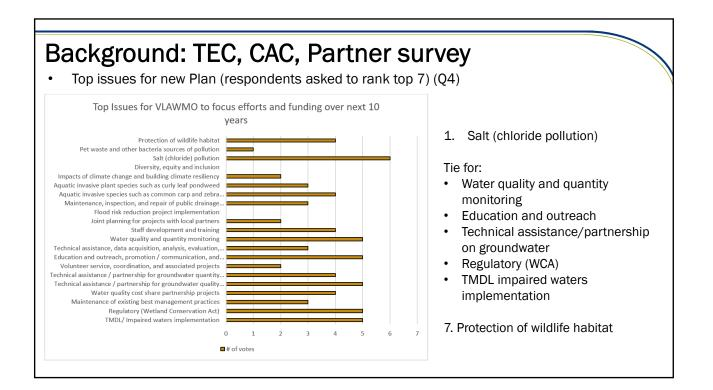


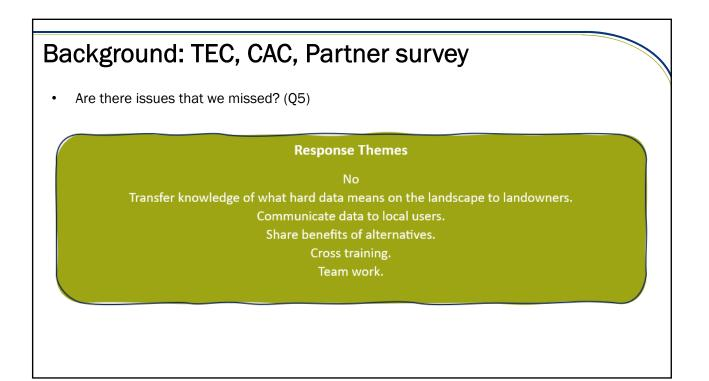
# Background: TEC, CAC, Partner survey

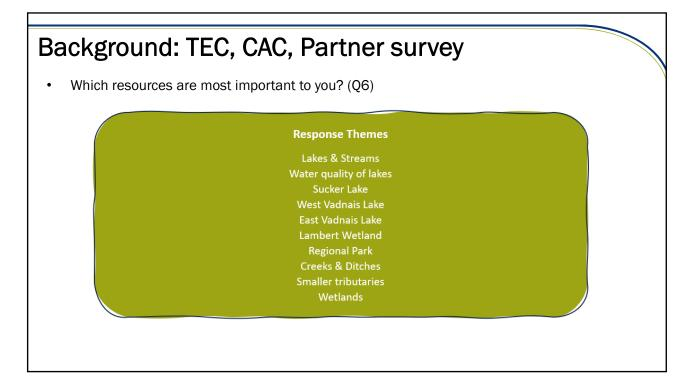
- 7-question survey
- Similar goals as public survey with more technical language
- Working to identify priorities for new Plan
- Asks for ranking of previously established priorities and to select top 7 from a list of 21
- Asks for possible priorities not already included
- Report included in Board packet

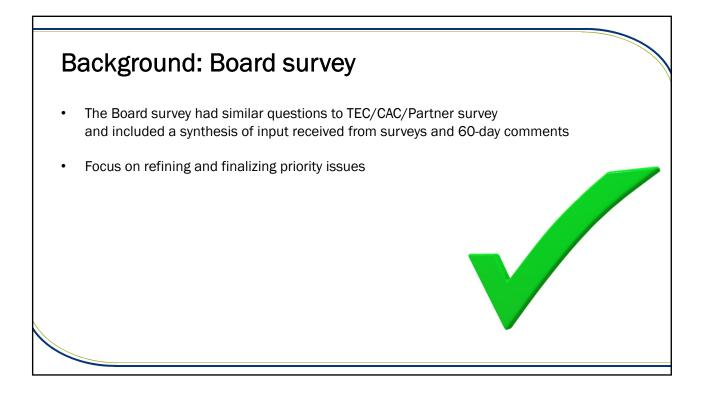




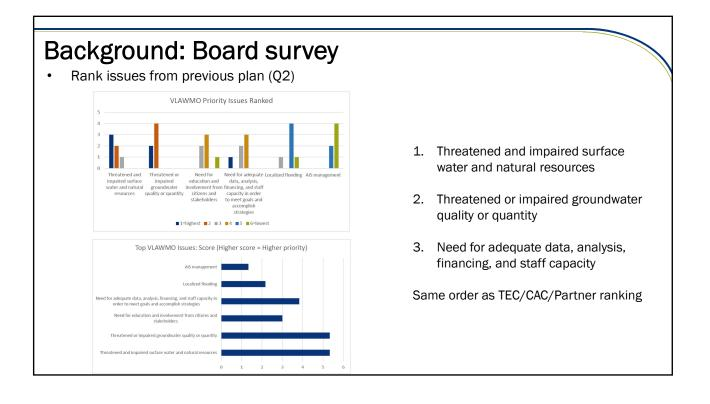






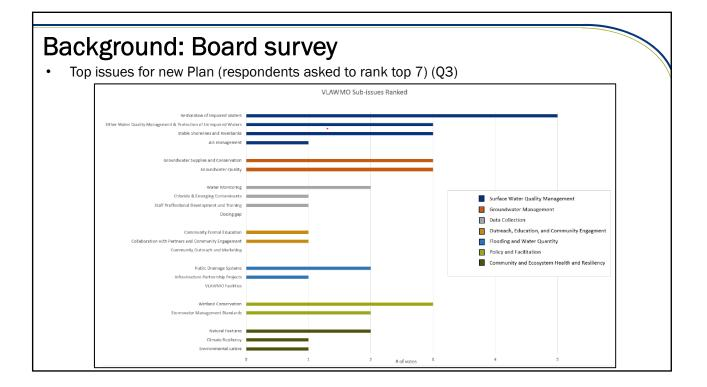


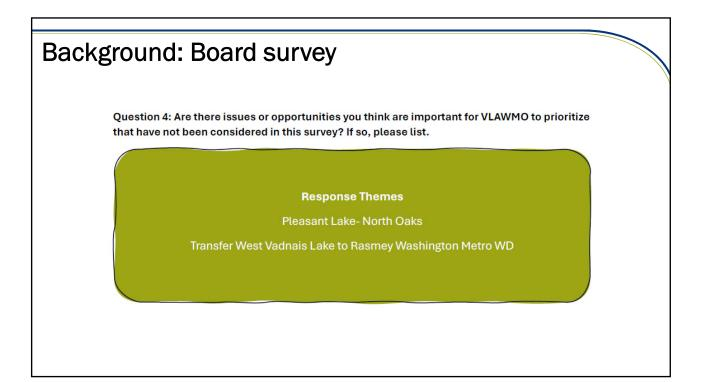
# Background: Board survey • Q1 Who? 6 respondents, with 100% participation Thank you!

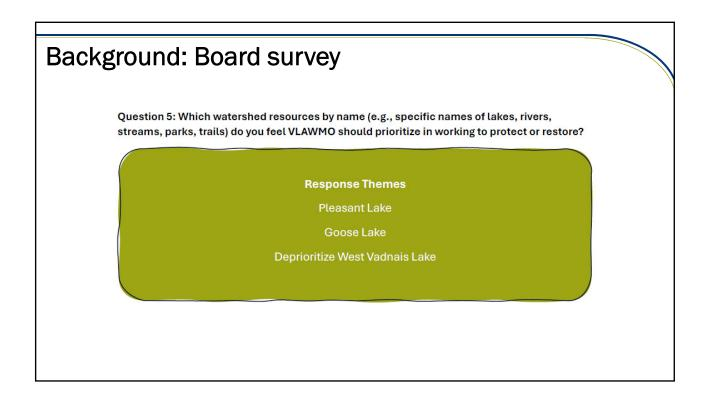


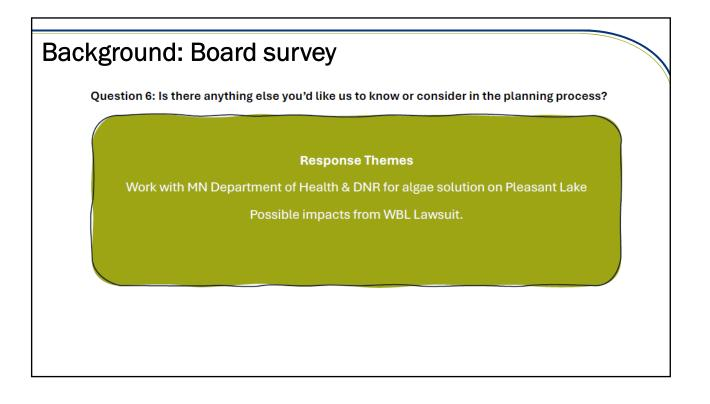
#### Background: Board survey

- Top sub-issues as selected by the Board with 3+ votes (respondents asked to rank top 7) (Q3)
  - 1. Restoration of impaired waters (5)
  - 2. Other water quality management and protection of unimpaired waters (3)
  - 3. Stable shorelines and riverbanks (3)
  - 4. Groundwater supplies and conservation (3)
  - 5. Groundwater quality (3)
  - 6. Wetland conservation (3)



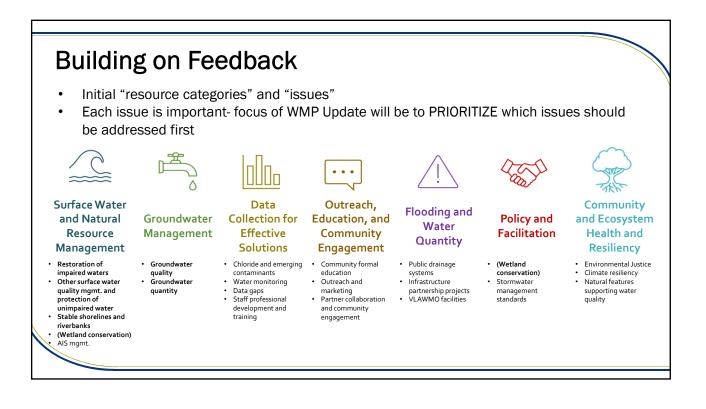


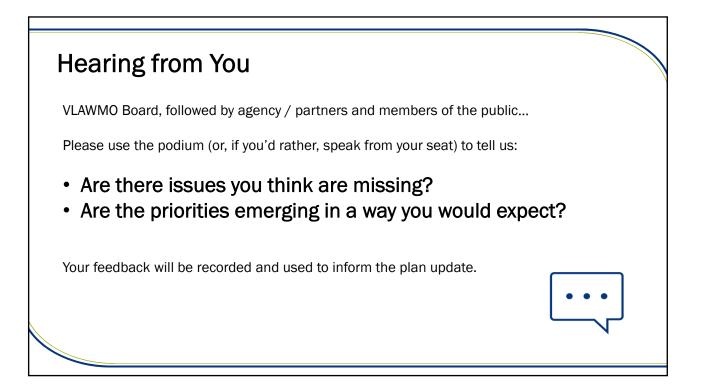






Consistent top "issues" withi resource category"		ndwater Data, Analysis, Education and Financing, Capacity	Aquat Invasi Speci
Public	TEC/ CAC/ Partners	Board	]
Protecting drinking water	Salt / chloride pollution (new)	Restoration of impaired waters	
Groundwater supplies	Water quality and quantity monitoring	Water quality mgmt. and protection of unimpaired waters (new)	
Wildlife habitat (new)	Education and outreach	Stable shorelines and riverbanks (new)	
Surface water / aquatic life	Groundwater quality	Groundwater supplies and conservation	
Algae blooms	Wetland conservation	Groundwater quality	1
Climate change / resilience (new)	Restoration of impaired wate	rs Wetland conservation	1







## Thank You and Next Steps

- Thank you for attending and for your feedback
- Next Steps:
  - Incorporate feedback heard in a summary document for discussion and consideration in June 26 Board Meeting
  - Begin plan writing after June 26 Board Meeting
  - Standing opportunities for public engagement and feedback:
    - Monthly TEC meetings
    - Bimonthly Board meetings
  - Follow VLAWMO Website for more updates during planning process

chensive Watershed Mana